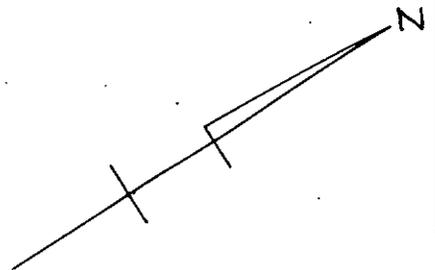


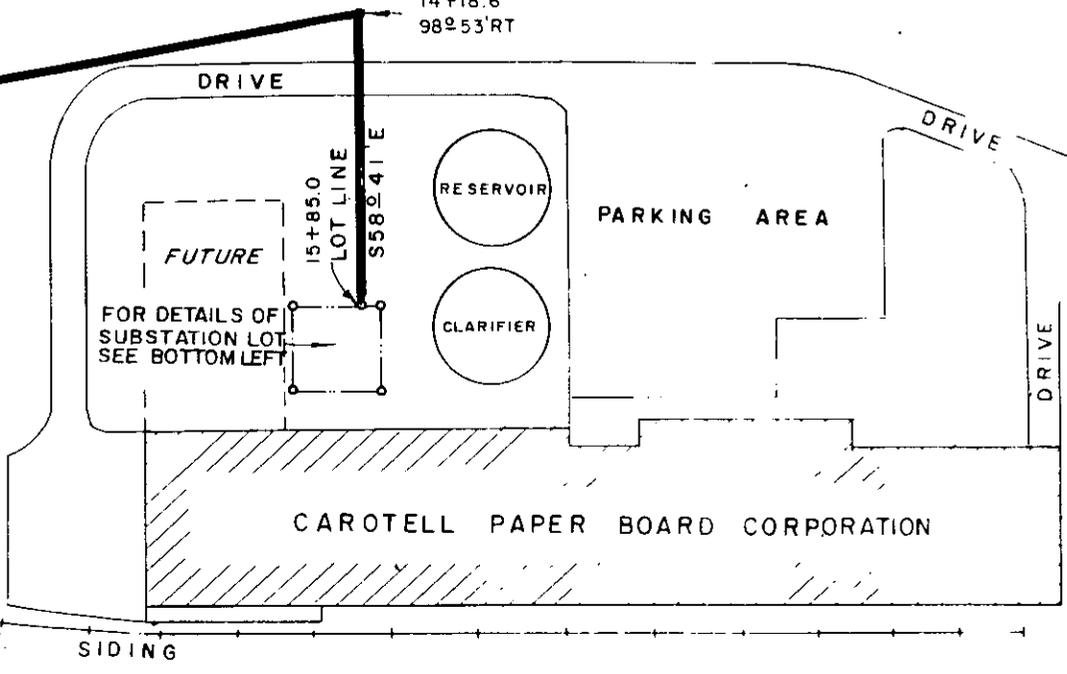
CAROTELL PAPER BOARD CORPORATION

LAGOON LAGOON



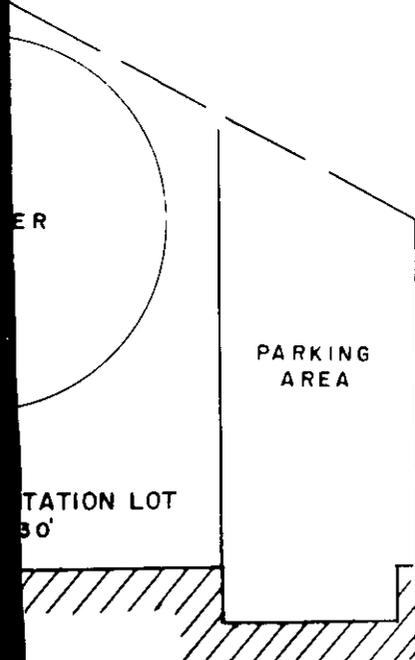
14+18.6
98°53'RT

N22°26'E
REF DWG NO 903-79



S70°24'W — 1126.0'
1389.4'

CAROTELL PAPER BOARD CORPORATION



NOTE
REVISED 5-27-63

CONC.
MON.

DUKE POWER COMPANY
SUBSTATION LOT
AND
TRANSMISSION LINE
TO SERVE

CAROTELL PAPER BOARD CORPORATION
TAYLORS, S.C.
GREENVILLE COUNTY

SCALE: 1"=100'
BOOK NO. 707

MAY 1, 1963
FILE NO. 154-92

dated June 14th, 1963 at 9:30 A.M. #32380