Augusta Road Corridor Strategic Plan

Stakeholder Workshop September 14, 2021

Project Purpose



An outline for an actionbased implementation strategy for improvements to the Augusta Road Corridor that engages relevant partners and is clear, concise, and goal-oriented.

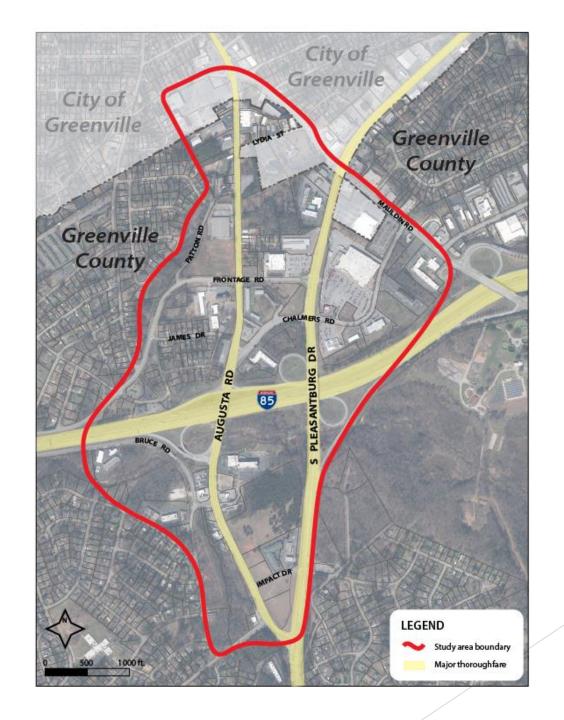
Context

- ► Housing
- Vulnerable populations
- ► Community Safety
- ► Gateway Design
- ► Development & Redevelopment
- ► Infrastructure

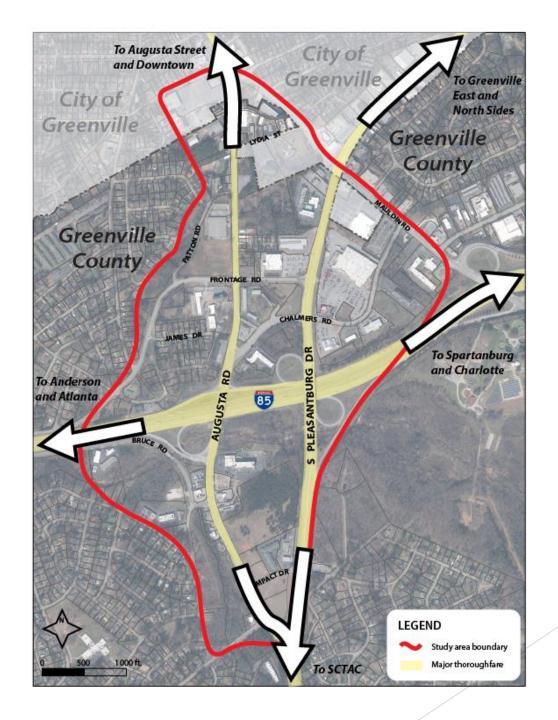


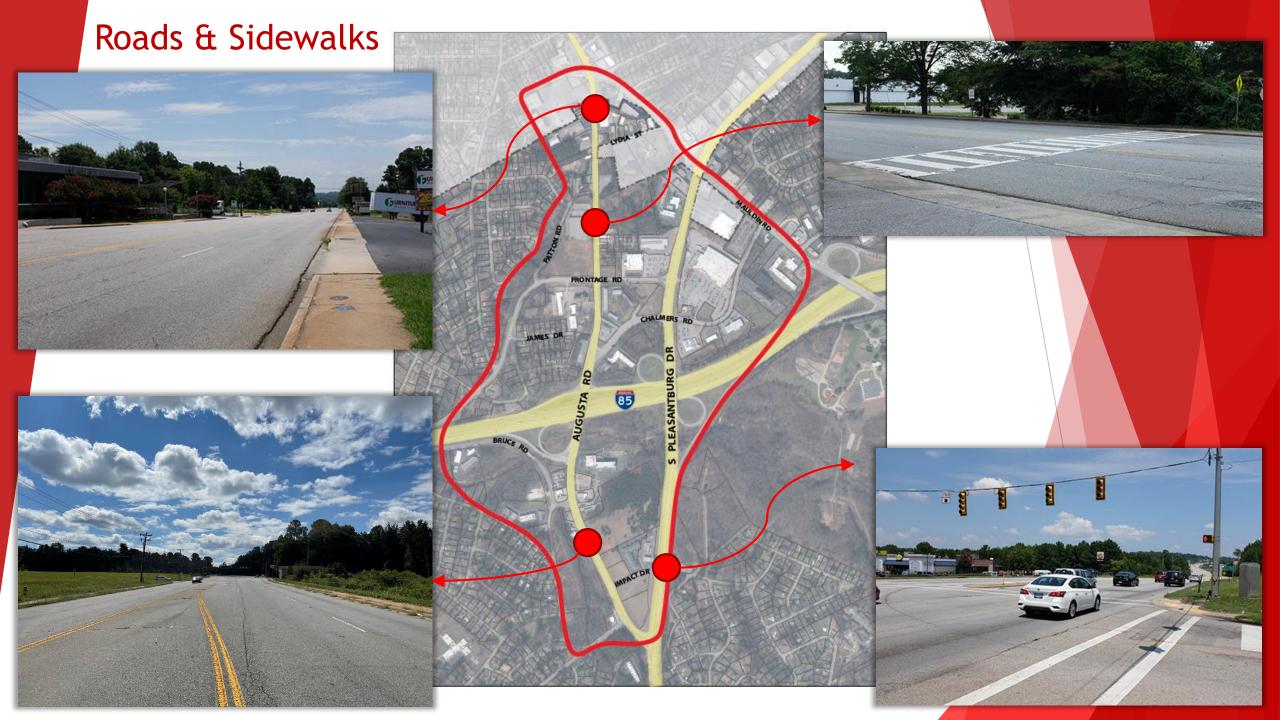


Base Map

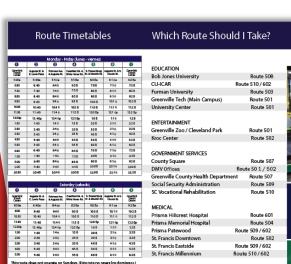


Regional Context





Transit



Cherrydale Shopping Center

Haywood Mall

TRANSPORTATION

Laurens Rd

Route 503

Route 510

Route 602

Route 503

Route 509 / 602

FIND

greenlink More mobile than ever.

Track the real-time location of your bus

using the FindGreenlink app.





864-438-3515

MELVIN S 23 765

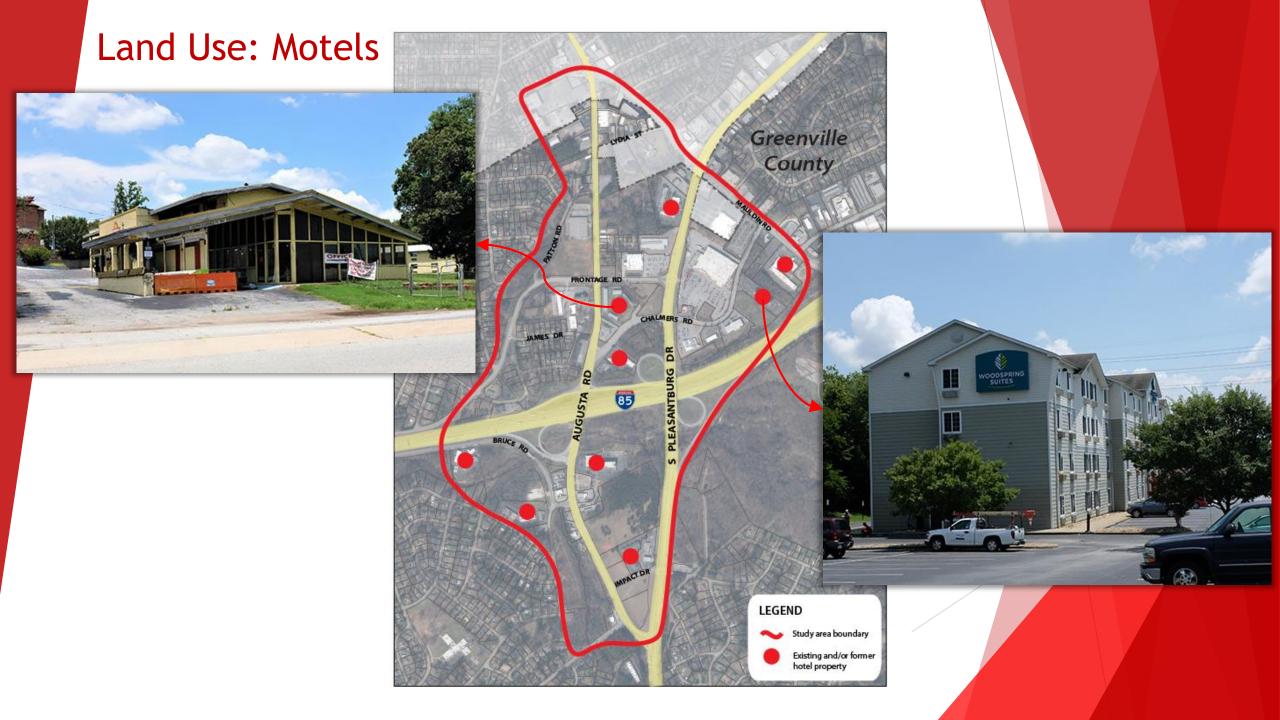
S-23- : 765→

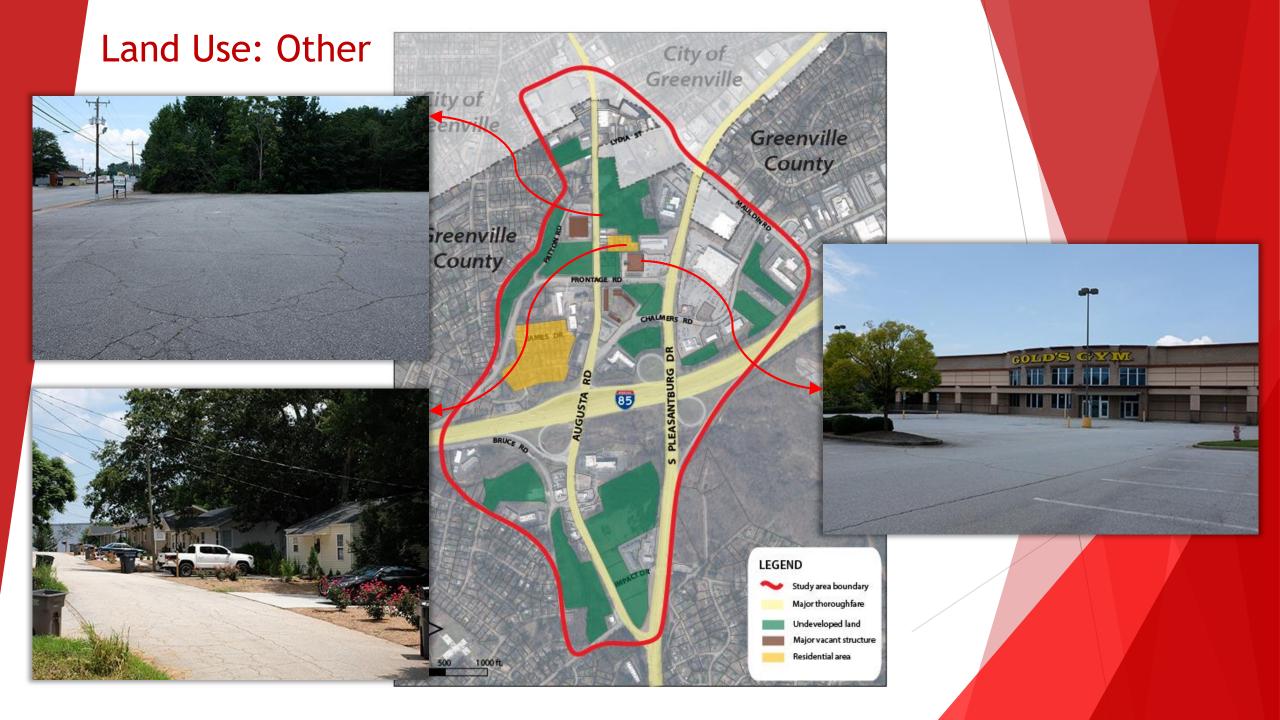
Natural Resources



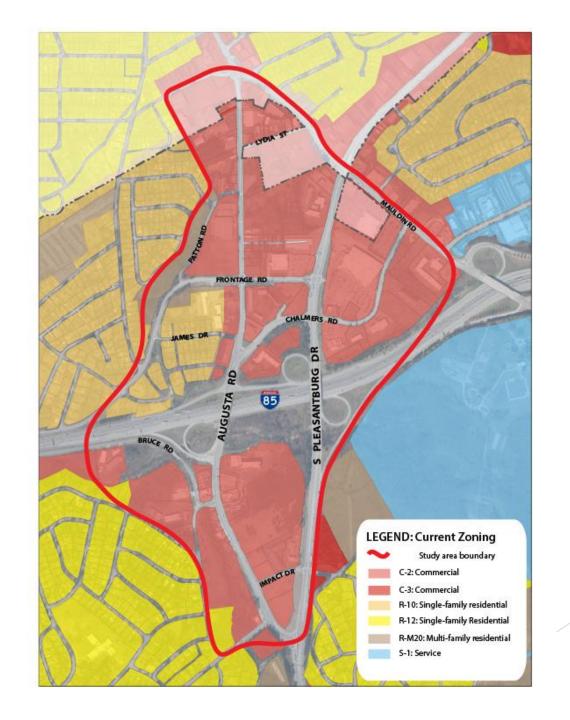








Current Zoning



Strategy



- Convene Stakeholders
- ► Research Policy
- ▶ Design Charrette
- Develop a plan of action
- Commit to Implementation



S.W.O.T. Analysis / Mapping Exercise

Timeline

AUGUSTA ROAD CORRIDOR STRATEGIC PLAN: TIMELINE (2021)

/ 10 0 0 0 m 1 1 10 m 12 0 m 12 0 m 1 2 m 1 2 m 1 m 1 m 2 m 1 (2 0 1 m 1)							
ACTIVITY	AUG	SEP	OCT	NOV	DEC	JAN	FEB
Background Research							
Stakeholder Workshop #1 - Kick-off		14-Sep					
Stakeholder Feedback Summary							
Market Assessment							
2-Day Community Workshop / Charrette							
Stakeholder Workshop #2 - Recommendations							
Implementation Plan Development							
Draft Report							
Final Report and Executive Summary							
Resolution by County Council / Partners							
		·					

For a list of specific meeting dates, times, and locations please visit our website at

www.gcplanning.org or give us a call at (864) 467-7279

Contact Information

► Phone: 864.467.7279

864.467.7047

► Email: <u>astone@greenvillecounty.org</u>

tcoker@greenvillecounty.org

▶ Web: www.gcplanning.org

► Address: 301 University Ridge, Suite 3800

Greenville, SC 29601